# -	ரிமையுடையது / All Rights reserved	
මධාව නේ අධ්යාපන දෙපාර්තමේන්තුව Ing මධාර අධ්යාපන දෙපාර්තමේන්තුව Ing මධ්	நுமையுடையது / Art Nights reserved த்திய மாகால இதில் அதில் நடியில் பிரும்பில் இது கூறியில் இது க	🌃 පළාත් අධාාපන දෙපාර්තමේන්තු: 🎇 🕻 🧖 🧖 🗓
Grade 7	Year End Test - 2019	61 E I
	Geography I	Time: Two Hours
Name/ Index No :		
11	aper consists of 20 multiple choice questions. The instructions given to answer the questions.	
• For the questions fro	om 1 to 5, choose the most appropriate answ	ver form the brackets.
	nt around its own axis while revolving round t	
2. African continent and Yellow Sea / Timor S	d Asian continent are bounded by	(Red Sea /
	east monsoon / South east monsoon).	ne months of March and April.
4. Information represen conventional signs. (ted on the map is shown in the	by
•	et that is called as "earth's lungs" was burnt i (Kongo forest / Amazon forest	_
• For the questions for	rm 6 to 10, match A and B Columns.	
6. Terraced cultivated la	A. ands can be seen in abundance.	B. Jaffna
7. Scrubs is a main char	acteristic of the physical landscape.	Nuwara-Eliya
8. Flood occurs during s	south - west monsoon	Anuradhapura
9. Ground water is used	for the cultivation in limestone mixed soil.	Hambantota
10. Mahaweli Planned s main component of the	ettlements with all facilities is a cultural landscape.	Ratnapura
• For the questions fro it is false.	om 11 to 15 read the statement carefully an	d circle T if it is true and circle I
11. China is a country lo	ocated in Southern Hemisphere.	(T/F)
12. Arugambe coastal li	ne in eastern coast of Sri Lanka is a popular t	ourist hub. (T/F)

Geography - Grade 7 Page 01

13. The most of cyclones that hit Sri Lanka origin in Bay of Bengal.

(T/F)

14. Tsunami can occurs duet to volcanic irruption and falling of meteoroid into the ocean.

(T/F)

15. Temperate climatic zone is located between Tropic of Cancer and Tropic of Capricorn.

(T/F)

• For the questions from 16 to 20, write the number of correct answer on the dotted line.

16. Which continent lies across equator.

I. North America

II. Europe

III. Australia

IV. Asia

17. The answer gives only man made heritages is..

I. Kandy sacred city, Dambulla Viharaya, Galle fort

II. Sigiriya, Sinharaja forest, Dambulla Viharaya

III. Anuradhapura sacred city, Yapahuwa, Galle fort

IV. Galle fort, Hortain plain, Polonnaruwa ruins city.

18. Which is not responsible for droughts?

I. Setting fire on forests

II. Filling low lands

III. Increasing global warming IV. Dry wind

19. Which district is not located in the boundary of Central province?

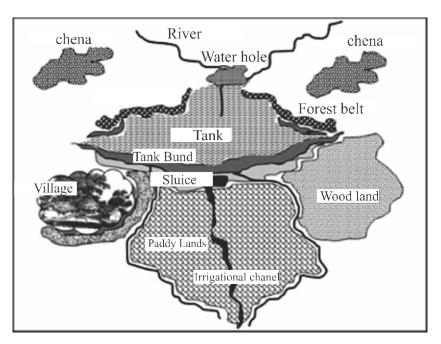
I. Kurunegala

II. Ratnapura

III. Badulla

IV. Monaragala

20. The following map deicts salient features of a certain landscape of Sri Lanka.



The above diagram depicts the landscape of...

I. Wet zone

II. Dry Zone

III. Hill region

IV. Coastal zone

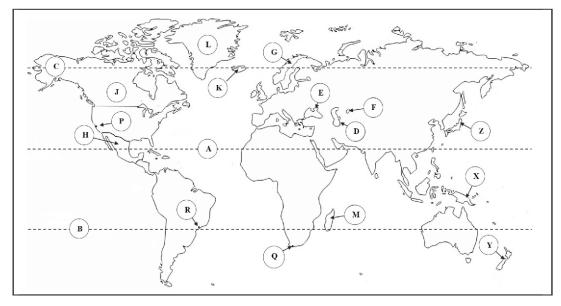
Geography - Grade 7 Page 02

Geography II

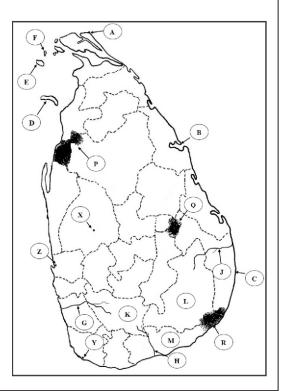
Instructions:

- * Question No. 1 is compulsory. It consists of Part A, B and C.
- * Choose **four** questions from question No. 2 to 7.
- * Answer **five** questions altogether.
- 01 A. Answer the following questions based on the map of world.

 $(1 \times 6 = 06 \text{ marks})$

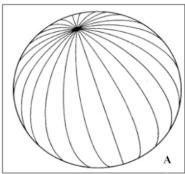


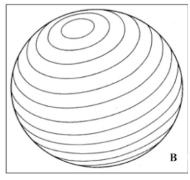
- I. Which letter denotes Tropic of Cancor among letters A, B and C?
- II. Which letter shows the Caspian Sea among letters D, E and F?
- III. Which letter depicts Norway among letters G, H and J?
- IV. Which letter denotes iceland among letters K, L and M?
- V. Which letter shows Rio de Janeiro among letters P,Q and R?
- IV. Which letter depicts New-Zealand that won runners up in World Cricket Cup among letters X, Y and Z?
- B. Answer the following questions based on the map of Sri Lanka. $(1 \times 6 = 06 \text{ marks})$
- I. Which letter shows Sangamankanda point among letters A,B and C?
- II. Which letter depicts Delft island among letters D, E and F?
- III. Which letter denotes Kalu Ganga that floods occur frequently among letters G, H and J?
- IV. Which letter denotes Hambantota that droughts occur among letters K,L and M?
- V. Which letter shows Willpattu National Park among letters P, Q and R?
- VI. Which letter depicts Katunayake Investment Promotion Zone among letters K, Y, and Z.



Geography - Grade 7 Page 03

2. The following diagrams depicts imaginary lines. Identify and name these imaginary lines. Write your answer against the relevant letter. $(1.5 \times 2 = 03)$





II. Names of seas are given in the brackets. Choose the seas that are connected to the Atlantic Ocean and name them. (04 marks)

(Arabian Sea / Caribbean Sea / Baltic Sea / Earl Sea / Okotsk Sea / North Sea / Yellow Sea / Mediterranean Sea / Beaufort sea / Caspian Sea / Red Sea / Japanese Sea)

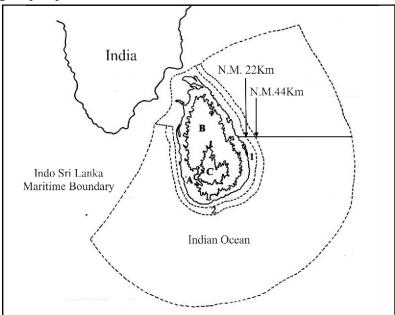
III. A. Name two islands that belong to Asian Continent except Sri Lanka.

(02 marks)

B. In which continents the following countries are located.

(03 marks)

- a. Brazil
- b. Sudan
- c. France
- 3. The following map depicts sea limits and relief zones of Sri Lanka.



I. Name the three sea limits shown in the map 1, 2 and 3.

(03 marks)

II. a. Name two relief zones that are named as A and B in the above map.

(02 marks)

b. Write two examples for residual hills that can be seen in the zone B.

(02 marks)

- III. C in the map depicts Central hills. Name five topographical features in that relief zone. (05 marks)
- 4. I. Write the religious groups that celebrate the following religious ceremonies.
 - A. Thaipongal
- B. Haji
- C. Madu festival

(03 marks)

II. Namal the four main ethnic groups live in Sri Lanka.

(04 marks)

III. A) Name three south Asian countries except Sri Lanka.

(03 marks)

B) 'Sri Lanka has acquired relatively higher level in the field of social development when compare with other South Asian countries'. Write two factors to prove the statement.

(02 marks)

5. I. Natural disasters are given in the following box. Choose three disasters that intensify due to human activitirities. (03 marks)

Earthquakes / Landslides / Floods / Tsunami / Droughts / lightning.

- II. Write two natural factors and two human factors that cause landslides. (04 marks)
- III. State five steps that can be taken to minimize the impacts of lighting. (05 marks)
- 6. The following diagrams depict two plant species that can be found in two different landscapes.





- Type A and B plants can be seen in which landscapes? Choose the answer from the brackets, & Write your answer against the relevant letters.
 - (Hill country landscape / Coastal landscape / Dry zone landscape / Jaffna Peninsular and immediate islands/ Wet zone landscape) $(1.5 \times 2 = 03 \text{ marks})$
- II. A. Name two districts in eastern province where there is the dry zone landscape. (02 marks) B. Name two prominent climatic characteristics in dry zone landscape. (02 marks)
- III. Write five special characteristics that can be seen in the human landscape of wet zone. (05 marks)
- 7. I. Name three factors affecting climate change.

- (03 marks)
- II. Write four disasters that occur due to increasing of atmospheric temperature.
- (04 marks)
- III. The Three main steps of the Disaster Management Cycle is given in the following table. Choose the relevant action that is taken during a disaster form the brackets and write it in the correct column.

(05 marks)

Ĩ ØÑŐMØÑŇŌÑŒE	Ī ÑŒŐŎŌŒĬ during disaster	Ī ÑŃŎQÑÆ	
	•		
•	•		

Collect victims to safety place, plan the activities to restore the mental health of the victims, Identify the zones and moving away from them, provide food and beverages to the refuges, protect hazardous catchment areas.



Geography - Grade 7 Page 05