

# **PROVINCIAL DEPARTMENT OF EDUCATION - NORTH WESTERN PROVINCE**

# **SECOND TERM TEST 2019**

**GEOGRAPHY** 

### Grade 09

Name / Index No. :

### PART - A

### Answer all the questions.

- Select the most suitable answer and write it on the given space for question No. 01 to 05.
- 01 Out of main rivers, 34 rivers starting from hill country, flow in an ...... pattern. (Aerial/Dendritic/Trellis)
- 02 Dubai mall is the largest ...... centrer in the world. (communication / trade / sports )
- 03 Drinage and soil are ...... factors the affect to the distribution of population. (physical/cultural/human)
- 05 Animal species like snow dog, sable and mink can be seen in ...... forests. (Deciduous / tropical rain / coniferous)

### • If the following sentences are correct put $(\checkmark)$ if not put $(\bigstar)$ for question No. 06 to 10.

06	Physical landscape of Sri Lanka caused for the human activities.	(	)
07	In the rurban settlements, rural features can be seen than the urban features.	(	)
08	Rivers, Amudaria and Serderia flow in to capsian sea.	(	)
09	Gampaha is the district that has the highest density of population.	(	)
10	The motherland of main religions like Buddhism, Hinduism, Islam and Catholic is the A	.sia.(	)

Two hours

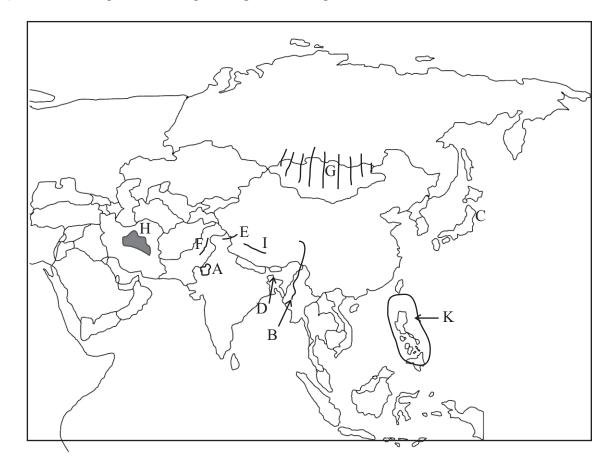
•	Underline the most suitable answer for o	question No	. 11 to 15.
11	The area that receives the lowest rainfall in	the world is	,
	(1) Gobi desert	(2)	Atacama desert
	(3) Thar desert	(4)	Sahara desert
12	The islands that are located in the continen	t of Asia are,	
	(1) Sumathra, Thasmenia	(2)	Bornio, Madagascar
	(3) Taiwan, Java	(4)	Hawai, Sri Lanka
13	'Jacobabad' city is located in,		
	(1) Afghanistan	(2)	Pakistan
	(3) India	(4)	Bangladesh
14	An Asian country that conducts the industr	ies based an	raw materials and mineral oil is,
	(1) Philippine	(2)	Singapore
	(3) Sri Lanka	(4)	Japan
15	The district that has the third largest popula	ation in Sri L	anka is,
	(1) Kandy	(2)	Kurunegala
	(3) Gampaha	(4)	Kalutara
•	Match 'A' with 'B' and write the letter in	front of it.	
	"A"		"B"
16	Ritigala, Sigiriya, Mihintale	()	A areas spreaded mangroves
17	Haputale, Galagedara, Ginigathhena	()	B Residual hills
18	Bundala, Kalametiya, Anawilundawa	()	C high peaks
19	Thotupola, Kirigalpotta, Namunukula	()	D Plateaus
20	Kandy, Hatton, Welimada	()	E Gaps
			F Plains

# Grade 09

## Second Term Test - 2019

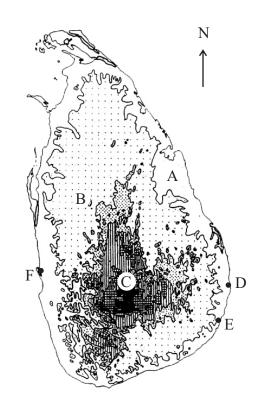
### • Answer five questions including the first question.

01 (A) Answer the questions using the map of Asian region.



- (1) Name the desert shown by letter A.
- (2) Name the river shown by letter B.
- (3) Write the letter that shown the Suleiman mountain range.
- (4) What is the letter shows Japan which is a main industrial country in the world.
- (5) Name the country that is sparsely populated in the world shown by letter G.
- (6) Write the name of the group of Islands shown by letter K.
- (7) Write the letter that shows the country in South Asia which faces floods frequently.
- (8) Name the plateau area shown by letter H. (08m.)

- (B) 1. Name the relief zones shown by letters A, B anc C. (03m.)
  - 2. Name the point shown by letter D. (01m.)
  - 3. Name the bay shown by letter E. (01m.)
  - 4. Name the lagoon shown by letter F. (01m.)
  - 5. Name 02 residual hills located in the 'B' zone. (02m.)

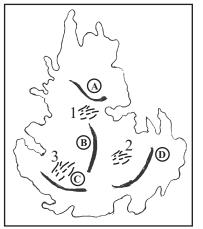


02



- (i) Write the main three sectors of economic activities shown by letter A, B, C. (03m.)
- (ii) Name 03 economic activities belong to the sector shown by letter A. (03m.)
- (ii) (a) Name the province that economic activities belong to sector shown by letter B spreaded mostly in Sri Lanka. (01m.)
  - (b) Write 02 environmental problems related to the spread of this above mentioned sector. (04m.)

03 (i) Name the main mountain ranges shown by letters A, B, C, D in the following map. (04m.)



- (ii) Name the plateaus shown by No. 1, 2, 3 respectively. (03m.)
- (iii) Write the importance of the central hills in Sri Lanka using 02 facts. (04m.)
- 04 (i) Name 03 river valley civilizations that belong to the Asian region. (03m.)
  - (ii) Complete the following table.

(04m.)

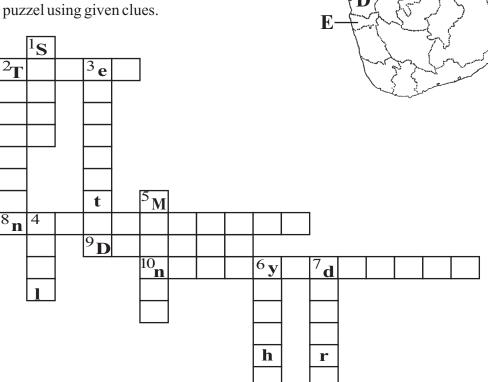
Type of humans	Features of the body	Living countries
Mongoloid	<ol> <li></li> <li>* People are short and tall</li> </ol>	* Japan 2
3	<ul><li>* Curly hair</li><li>* Fair in complexion</li></ul>	4 * Sri Lanka

- (iii) Write 2 facts for the importance of Japan as the main industrial country in Asia. (04m.)
- 05 Complete the following table using the natural vegetation in the climatic zone in Sri Lanka.

Type of Vegetation	Spreaded areas	Special features
Tropical wet forests	1 Morapitiya	<ul><li>* Trees grow throughout the year.</li><li>2</li></ul>
Dry mixed evergreen forests	3 4	<ul> <li>* Forests are light green in colour</li> <li>5</li> </ul>
6	Piduruthalagala 8	<ul> <li>7</li> <li>* With the increase in the altitude, height of the trees gets reduced gradually.</li> </ul>
Mangroves	9 10	<ul> <li>* Roots spread above water. They are called respiratory roots.</li> <li>11.</li> </ul>

(11m.)

- 06 (i) Name 02 main countries that densely populated in Asia.
  - Name the 3 districts shown by A, B and C which (ii) are sparsely populated in the given map of Sri Lanka. (03m.)
  - (iii) (a) Name the two districts shown by D and E that densely populated in the given map.
    - What is the province that above two (b) districts belong.
    - Write 03 facts for high density of (c) population in that province. (06m.)
- Complete the puzzel using given clues. 07

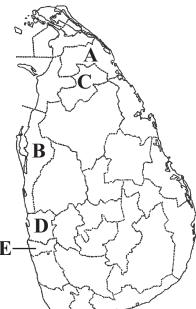


### Down

- The largest irrigation system in Pakistan is under this river. 1.
- 2. A large mountain rang in Asia.
- The highest mountain peak in the world. 3.
- The boundary that separates the continents of Asia from the continent of Europe. 4.
- A district in Sri Lanka which has less density of population. 5.
- A main motor bike company in the world. 6.
- 7. These areas are mostly sparsely populated areas.

### **Across**

- It is called as the Rooftop of the world. 2.
- 8. The district that has the lowest temperature in Sri Lanka.
- A head that belong to the southern province. 9.
- An area that distributed the low country forests in Sri Lanka. 10.



(02m.)

(11m.)

206) <b>v</b> 14) 4 1 ( <i>I</i> 2 (i (i 3 (i (i (i	Aerial ✓ (A) (B) (i) (ii) (iii) (iii) (i) (i)	<ul> <li>(07)</li> <li>(15)</li> <li>(i)</li> <li>(vi)</li> <li>(ii)</li> <li>(iv)</li> <li>(v)</li> <li>A</li> <li>raring</li> <li>(a)</li> <li>(b)</li> <li>A</li> <li>1.</li> <li>for to</li> <li>anima</li> </ul>	Govin Nega Agric anim Weste Water Knuc Kand urist in	opine Coast amanka nda hel mbo cultural als / cu ern r pollut kles y plate ndustry	x B Irawa (vii) tal plai anda P la/Kat la/Kat l ltivate tion/A B cau y / bio	Phys (09) (12) adi Bang n coint taragar B d crops d crops air poll Pidur 2.	sical × E lades: B ma / Si Indu s / fish ution	Interr (iii) igiriya/ strial ning ind / Gathen agala	dry ✓ A ✓ - II F (viii) mediat Arug ⁄ Ritiga C ustry/	(11) (19) (iv) Tibet e plain ambay la Servi Tea, R	(05) 1 C plateau C c c c ubber p	(12) (20) (v) u Centra olantati ands		golia	$2 \times 20 = 40$
$\begin{array}{c} 06) & \checkmark \\ 14) & 4 \\ 1 & (I \\ (I \\ 2 \\ (i \\ (i \\ 3 \\ (i \\ (i \\ 4 \\ (i \\ 4 \\ (i \\ 4 \\ (i \\ 14) \\ (i \\ 14)$	<ul> <li>✓ 4</li> <li>(A)</li> <li>(B)</li> <li>(i)</li> <li>(ii)</li> <li>(iii)</li> <li>(iii)</li> </ul>	(07) (15) (i) (ii) (ii) (iv) (v) A raring (a) (b) A 1. for to anima corre	× 2 Thar Philip A Sanga Govin Nega Agric anim Wester Knuc Kand urist in als / fo	(08) (16) (16) opine Coast amank nda hel mbo cultural als / cu ern r pollut kles y plate ndustry	x B Irawa (vii) tal plai anda P la/Kat la/Kat l ltivate tion/A B cau y / bio	(09) (12) adi Bang n ooint taragar B d crops d crops tir poll Pidur 2.	× E lades: B na/Si Indu s/fish ution	(10) (18) PART (iii) h Interr (iii) igiriya/ sstrial hing ind / Gathen agala	✓ A F (viii) mediat Arug Ritiga C ustry/	(19) (iv) Tibet e plain ambay la Servi Tea, R	1 C platear C ces ubber p	(12) (20) (v) u Centra olantati ands	3 D Mong al hills on	(2 golia	
14) 4 14) 4 14) (4 (1 12 (i (i (i 13 (i (i 14 (i 14 (i	(A) (B) (ii) (iii) (iii) (iii)	<ul> <li>(i)</li> <li>(vi)</li> <li>(i)</li> <li>(ii)</li> <li>(iv)</li> <li>(v)</li> <li>A</li> <li>raring</li> <li>(a)</li> <li>(b)</li> <li>A</li> <li>1.</li> <li>for to</li> <li>anima</li> <li>correct</li> </ul>	2 Thar Philip A Sanga Govin Nega Agric ganim Weste Kand urist in als / fo	(16) (ii) ppine Coast amanka nda hel mbo cultural als/cu ern r pollut kles y plate ndustry	B Irawa (vii) tal plai anda P la/Kat la/Kat la/Kat sau y / bio	(12) adi Bang n ooint taragar B d crops iir poll Pidur 2.	E lades: B ma / Si Indu s / fish ution	(18) PART (iii) h Interr (iii) igiriya/ astrial hing ind / Gathen agala	A F - II F (viii) mediat Arug Ritiga C ustry/	(19) (iv) Tibet e plain ambay la Servi Tea, R	C platea C ces ubber p	(20) (v) u Centra olantati ands	D Mong al hills on	(2 golia	
)1 (4 (I )2 (i (i )3 (i (i (i )4 (i	(A) (B) (ii) (iii) (iii) (iii) (iii)	<ul> <li>(i)</li> <li>(vi)</li> <li>(ii)</li> <li>(iv)</li> <li>(v)</li> <li>A</li> <li>raring</li> <li>(a)</li> <li>(b)</li> <li>A</li> <li>1.</li> <li>for to</li> <li>anima</li> <li>correct</li> </ul>	Thar Philip A Sanga Govin Nega Agric anim Westa Kand urist in als / fo	(ii) opine Coast amanka nda hel mbo cultural als / cu ern r pollut kles y plate ndustry	Irawa (vii) tal plai anda P la / Kat l ltivate tion / A B cau y / bio	adi Bang n coint taragar d crops d crops tir poll Pidur 2.	lades B na/Si Indu s/fish ution	PART (iii) h Interr (iii) igiriya/ sstrial hing ind / Gathen agala	F <b>- II</b> F (viii) mediat Arug Ritiga C ustry/	(iv) Tibet e plain ambay la Servi Tea, R	C platea C ces ubber p	(v) u Centra olantati ands	Mon <sub>s</sub> al hills on	golia	x 20 = 40 s
(H )2 (i (i )3 (i (i (i )4 (i	<ul> <li>(B)</li> <li>(i)</li> <li>(ii)</li> <li>(ii)</li> <li>(iii)</li> <li>(iii)</li> </ul>	(vi) (i) (ii) (iv) (v) A raring (a) (b) A 1. for to anima correc	Philip A Sanga Govin Nega Agric ganim Westa Water Knuc Kand urist in	opine Coast amanka nda hel mbo cultural als / cu ern r pollut kles y plate ndustry	(vii) tal plai anda P la / Kat l ltivate tion / A B cau y / bio	Bang n Point taragar d crops d crops tir poll Pidur 2.	lades B na/Si Indu s/fish ution	(iii) h Interr (iii) igiriya/ sstrial ning ind / Gathen agala	F (viii) nediat Arug 'Ritiga C ustry/	Tibet e plain ambay la Servi Tea, R	platea C ces ubber p	u Centra olantati ands	al hills on	golia	x 20 = 40 r
(H )2 (i (i )3 (i (i (i )4 (i	<ul> <li>(B)</li> <li>(i)</li> <li>(ii)</li> <li>(ii)</li> <li>(iii)</li> <li>(iii)</li> </ul>	(vi) (i) (ii) (iv) (v) A raring (a) (b) A 1. for to anima correc	Philip A Sanga Govin Nega Agric ganim Westa Water Knuc Kand urist in	opine Coast amanka nda hel mbo cultural als / cu ern r pollut kles y plate ndustry	(vii) tal plai anda P la / Kat l ltivate tion / A B cau y / bio	Bang n Point taragar d crops d crops tir poll Pidur 2.	lades B na/Si Indu s/fish ution	(iii) h Interr (iii) igiriya/ sstrial ning ind / Gathen agala	F (viii) nediat Arug 'Ritiga C ustry/	Tibet e plain ambay la Servi Tea, R	platea C ces ubber p	u Centra olantati ands	al hills on	-	
(H )2 (i (i )3 (i (i (i )4 (i	<ul> <li>(B)</li> <li>(i)</li> <li>(ii)</li> <li>(ii)</li> <li>(iii)</li> <li>(iii)</li> </ul>	(vi) (i) (ii) (iv) (v) A raring (a) (b) A 1. for to anima correc	Philip A Sanga Govin Nega Agric ganim Westa Water Knuc Kand urist in	opine Coast amanka nda hel mbo cultural als / cu ern r pollut kles y plate ndustry	(vii) tal plai anda P la / Kat l ltivate tion / A B cau y / bio	Bang n Point taragar d crops d crops tir poll Pidur 2.	B na/Si Indu s/fish ution	h Interr (iii) igiriya/ strial ning ind / Gathen agala	(viii) nediat Arug Ritiga C ustry/	Tibet e plain ambay la Servi Tea, R	platea C ces ubber p	u Centra olantati ands	al hills on	-	
12 (i (i 13 (i 13 (i (i 14 (i	(i) (ii) (iii) (i) (ii) (iii)	<ul> <li>(i)</li> <li>(ii)</li> <li>(iv)</li> <li>(v)</li> <li>A</li> <li>raring</li> <li>(a)</li> <li>(b)</li> <li>A</li> <li>1.</li> <li>for to</li> <li>anima</li> <li>correct</li> </ul>	A Sanga Govin Nega Agric ganim Wester Knuc Kand urist in als / fo	Coast amank nda hel mbo cultural als/cu ern r pollut kles y plate ndustry	tal plai anda P la / Kat l ltivate tion / A B cau y / bio	n Point taragar d crop: .ir poll Pidur 2.	B na/Si Indu s/fish ution	Interr (iii) igiriya/ strial ning ind / Gathen agala	nediat Arug Ritiga C ustry/	e plain ambay la Servi Tea, R	C ces ubber p	Centra olantati ands	on	N	
12 (i (i 13 (i 13 (i (i 14 (i	(i) (ii) (iii) (i) (ii) (iii)	<ul> <li>(ii)</li> <li>(iv)</li> <li>(v)</li> <li>A</li> <li>raring</li> <li>(a)</li> <li>(b)</li> <li>A</li> <li>1.</li> <li>for to</li> <li>anima</li> <li>correct</li> </ul>	Sanga Govir Nega Agric ganim Westa Water Knuc Kand urist in	amanka nda hel mbo cultural als / cu ern r pollut kles y plate ndustry	anda P la / Kat l ltivate tion / A B cau y / bio	eoint taragar d crops d crops tir poll Pidur 2.	na / Si Indu s / fish ution	(iii) igiriya/ strial ning ind / Gathen agala	Arug 'Ritiga C ustry/	ambay la Servi Tea, R	ces ubber p city of l	olantati ands	on	N	
(i (i )3 (i (i (i )4 (i	(ii) (iii) (i) (ii) (iii)	<ul> <li>(iv)</li> <li>(v)</li> <li>A</li> <li>raring</li> <li>(a)</li> <li>(b)</li> <li>A</li> <li>1.</li> <li>for to</li> <li>anima</li> <li>correct</li> </ul>	Govin Nega Agric ganim Wester Knuc Kand urist in als / fo	nda hel mbo cultural als / cu ern r pollut kles y plate ndustry	la/Kat l ltivate tion/A B cau y / bio	B d crop: ir poll Pidur 2.	Indu s / fish ution /	igiriya/ strial ning ind / Gathen agala	'Ritiga C ustry/	la Servi Tea, R	ces ubber p city of l	ands			
(i (i )3 (i (i (i )4 (i	(ii) (iii) (i) (ii) (iii)	(v) A raring (a) (b) A 1. for to anima correc	Nega Agric ganim Weste Water Knuc Kand urist in	mbo cultural als / cu ern r pollut kles y plate ndustry	l ltivate tion / A B cau y / bio	B ed crops Air poll Pidur 2.	Indu s / fish ution /	strial ning ind / Gather agala	C ustry/	Servi Tea, R e/ Scar	ubber p	ands		N	
(i (i )3 (i (i (i )4 (i	(ii) (iii) (i) (ii) (iii)	A raring (a) (b) A 1. for to anima correc	Agric ganima Wester Water Knuc Kand urist in	cultural als / cu ern r pollut kles y plate ndustry	ltivate tion / A B cau y / bio	d crops air poll Pidur 2.	s / fish ution /	ning ind / Gather agala	ustry/	Tea, R e/ Scar	ubber p	ands		N	
(i (i )3 (i (i (i )4 (i	(ii) (iii) (i) (ii) (iii)	raring (a) (b) A 1. for to anima correc	ganima Wester Water Knuc Kand urist in als / fo	als / cu ern r pollut kles y plate ndustry	ltivate tion / A B cau y / bio	d crops air poll Pidur 2.	s / fish ution /	ning ind / Gather agala	ustry/	Tea, R e/ Scar	ubber p	ands		N	
(i )3 (i (i (i )4 (i	(iii) (i) (ii) (iii)	<ul> <li>(a)</li> <li>(b)</li> <li>A</li> <li>1.</li> <li>for to</li> <li>anima</li> <li>correct</li> </ul>	Wester Water Knuc Kand urist in als / fo	ern r pollut kles y plate ndustry	tion/A B eau y/bio	ir poll Pidur 2.	ution : uthal	/Gather	•	/ Scar	city of l	ands		N	
)3 (i (i (i )4 (i	(i) (ii) (iii)	(b) A 1. for to anima correc	Water Knuc Kand urist in als / fo	r pollut kles y plate ndustry	B eau y / bio	Pidur 2.	uthal	agala	r waste		•		D	N	
(i (i )4 (i	(ii) (iii)	A 1. for to anima correc	Knuc Kand urist in als / fc	kles y plate ndustry	B eau y / bio	Pidur 2.	uthal	agala	r waste		•		Л	NT	
(i (i )4 (i	(ii) (iii)	1. for to anima correc	Kand urist i als / fo	y plate ndustry	au y / bio	2.		•		С	Same	anala	D		
(i 04 (i	(iii)	for to anima corre	urist i als / fo	ndustry	y / bio		Weli							Nam	unukula
)4 (i		anima corre	als / fo	•	•			mada p				n plate		. ~	4.0
-	(i)	corre		or prod			•	-			•	•			wers / for ra
-	(i)		ct ansv	-	lucing	milk /	for g	rowing	fruits	/ for c	ultivati	ng veg	etable	s / G1V	ve marks for
-	(1)	HUM/2			~ <b>V</b> ~11~	/ N / -		1 <i>(</i>	Thenet	Tak	~~~~)				
(1			-			-	-		-		-	area han		~~~~	-
	(11)	1.					-	is yello		ur / F la	it face /	eyebro	ows are	grow	n
		2. 3.	Coca		aysia/	Korea	/ Sing	apore e	ас.,						
					onistor	n / Dolai	ston /	Arab co	Juntria	G					
G	(iii)	4. *		ice aut			Stall /	Alauce	Junune	5					
(1	(III)	*		ice elec			Pec.								
		*			-	-		el shin	buildi	ng che	mical	comni	iter Ro	bot te	chnology et
		*						al sector		11 <u>6</u> , en	, initear,	compe		000000	ennorogy er
		*						rial sector							
		*						ng raw-1		als and	minera	al oil.			
5 U	Use pa	age fro		o 49 in		•	<b>^</b>	0							
	(i)		/Indi												
	(ii)	А	Mula	tiv	В	Manı	ıar	С	Vavu	inia					
	(iii)	(a)	D	Gamp	paha	Е	Colo	ombo		(b)	West	ern			
,		(c)	Favor	urable	Clima	te / Inf	rastru	cture fa	acilitie	s / Edu	cationa	l facili	ties / H	Iealth	facilities / N
			job o	pportu	nities	/ Urba	nizati	ion / m	ore in	lustrie	s / mo	re serv	ice cei	nters /	Capital cit
			Com	nercia	l cities	/Harb	our/A	Airport							
7 <u>D</u>	Down	<u>l</u>													
1.	l.	. Sindu 2. Tien			Tien	shan	3.	Evere	est	4.	Ural	5.	Manı	nar	
6.	5.	Yama	ha	7.	desei	rt)[]=		PAS	T P/	<b>APF</b>	RS				
A	Acros				(		1	Ŵ	İŻ	ΪĪ					
2.	2.	Tibet		8.	Nuw	ara Eli	ya	<b>XX</b>	9.	Dond	ra	10.	Nakiy	yadeni	ya

Sri Lanka Biggest past papers Bank